Mighty Niagara Half Marathon

Lewiston to Youngstown, New York

Measured by Jeff John September 7, 2012

Runners may have use of entire road surface. Calibration course: Fort Niagara State Park 1000 ft.

Route Overview

Williams St

CANADA

6

River Rd

(SR-18F)

Niagara

River

3

2

CANADA

Oak /

Mohawk St.

Lake St

Youngstown

Lewiston

Oneida St (SR-18F)
N. 4th St (SR-18F)

Center St (SR-18F)

START

Elev.

433 Ft.

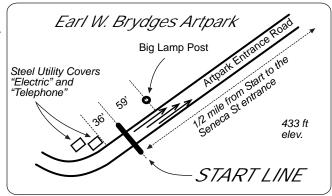
S. 9th St

F/N/SH 4-Mile Crk. Lake Ontario St. Park Lake Rd (SR-18F) Porter On The Lake Town Park Fort Niagara Mile Splits Flev State Park Scott Ave. START Artpark entrance road, 36' Chestnut St

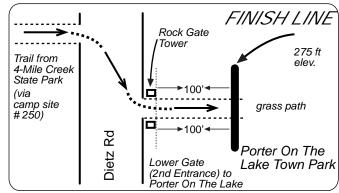
- past 2 large utility covers and 59' before big light pole.
- 1 MILE On Center St, in the east side driveway to Rite-Aid Plaza, 14' past Pole NG-33
- 2 MILE On River Rd at south edge of Chicora Rd.
- 3 MILE 4539 River Rd, 16' before Pole # 4549.
- 4 MILE 4257 River Rd, 95' past Pole # NG-4257.
- 5 MILE 3945 River Rd, 49' before Pole # 147.
- 6 MILE 3681 River Rd, 59' past Pole # 98.
- 7 MILE Main St at Hinman St, 61' past red fire hydrant.
- 8 MILE On Scott Rd in Fort Niagara State Park, 76' past mid-rd gate and 38' past Wood Plaza sign.
- 9 MILE Morgan Rd, past north toll booth to Fort Niagara and 70' past 3-post sign.
- 10 MILE 595 Lake Rd, 11' past Pole # NYT-59.
- 11 MILE 847 Lake Rd, 23' before Pole # 847.
- 12 MILE 4-Mile Creek Rd, 23' past stop sign at SR-18.
- **13 MILE** On grass path behind 4 Mile Creek site 250.
- FINISH 100' past gate towers at lower gate of Porter On The Lake Town Park.

Earl W. Brydges Artpark

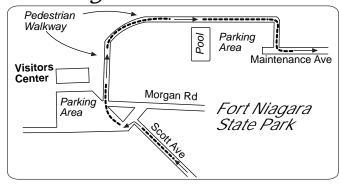
Start Area Detail



Finish Area Detail



Fort Niagara State Park Detail



Kilo Splits

- 5K ---- 4509 River Rd, 53' before Pole # NG-319
- 10K --- 990 River Rd, 20' before Pole # NM-990.
- 15K --- On Lake Rd, past entrance to Fort Niagara, and 103' past Pole # 214
- 20K --- On 2-Loop Dr in the 4-Mile Creek State Park and 18' before the east edge of the Park Store.