

Erie Basin Marina Observation

Deck

Veterans Race 5K

Buffalo, NY

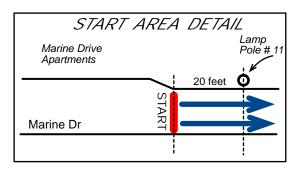
Veterans Race 5k
Map Page 1 of 2

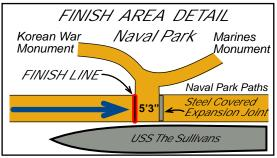
5 Km
October 24, 2021
Jeff John
BuffaloRunners.com
NY14076JG, Erie Basin Marina
This course was measured using the full width of the road and the Shortest Possible Route (SPR) except on Erie St where runners always stay to the right of the medians.
Maps Not to Scale.
GPS coordinates use datum WGS-84.
Exact split locations and detail maps on next page.

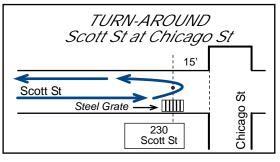
Erie Basin Marina Erie St Traffic Safety Cones or other barrier to Turn-Around extend length of median. START Marina Guard Templeton Landing House\ Chigago St Turn-Around Buffalo River Naval Park's Paved Pedestrian Paths USS The Sullivars S_{cott} St Canalside FINISH S_{cott} St

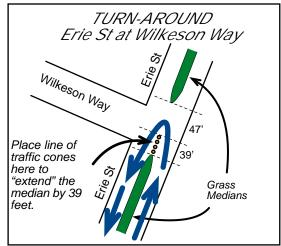
Veterans Race 5K Exact Locations of Key Race Course Points

SPLIT	GPS LAT	GPS LON	DETAILS
START	42.878159	-78.88057	Erie St behind the Naval Park's Korea War monument, and 20 feet north of Lamp Pole #11.
T/A Scott St / Chicago St	42.875513	-78.86715	On Scott St, 15 feet west of intersection with Chicago St, and at the center of the steel grate on the south side of Scott St.
1 MILE	42.876698	-78.87269	Scott St, between Washington St and Michigan Ave, 67 feet east of Lamp Pole #108 and 20 feet 8 inches west of Lamp Pole #118, and 216 feet east of edge of Buffalo News Bldg at 120 Scott St, and 518 feet west of Michagan Ave.
T/A Erie St / Wilkeson Way	42.879757	-78.88188	On Erie St and within the intersection of Erie St with Wilkeson Way. Traffic safety cones or other barrier must be deployed here to stretch the island to add distance. The T/A should be located 39 feet north of the island that is south of Wilkeson Way and 47 feet south of the island to the north of Wilkeson Way.
2 MILE	42.880455	-78.88841	On Erie St within the Erie Basin Marina and 67 feet north of Pole #16, and 57 feet south of Pole #18. (Runners are heading north).
3 MILE	42.878728	-78.88246	At the northern entrance to the Naval Park on Erie St near the intersect with Marine Dr and 4 ft 8 in past the last 5K/10K common point.
FINISH	42.877872	-78.88072	On the Naval Park's paved path adjacent the USS The Sulivans, and at the west edge of the intersecting sidewalk from the Korea and Marines monuments, and 5 ft 3 inches west of the steel expansion joint cover at the east edge of the intersecting sidewalk from the monuments, and 566 feet east of Erie St.









Veterans Race 5k
Map Page 2 of 2