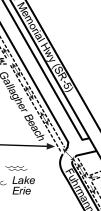
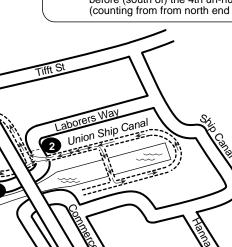
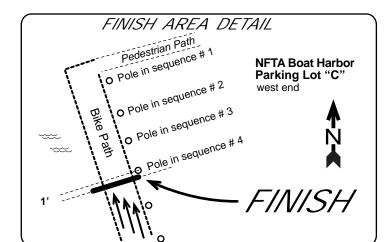
ESB Boat Harbor 5K **Buffalo**, NY **Certified Course** Course Distance: 5 Km NY14086JG July 2, 2014 Date Measured: Effective: 7/05/2014 Measured By: Jeff John Through: 12/31/2024 BuffaloRunners.com Calibration Course: NY14078JG Runners may have use of entire road Notes: surface to attain shortest distance. Mile Splits START On Main parking lot road of NFTA Boat Harbor between parking Lots "C" and "B" and in front of the "Fish Cleaning Station and Rest Rooms" and exactly at vertical center of telephone Pole # 1239-R. Runners will run south from this point. 1 MILE On Bike Path parralel to Rt-5 and south of Tifft St at start of turn toward Furhmann Blvd tunnel under Rt-5 and at east edge of the X-Walk.

- 2 MILE On the Bike Path adjacvent Laborers Way where Laborers Way runs parallel to Rt-5, and 43 feet before (south of) Lamp Pole # 45.
- 3 MILE On Bike Path on the west edge of NFTA Boat Harbor Parking Lot "D" and 15 feet before (east of) the 3rd sequential un-labeled Lamp Post.
- FINISH On Bike Path at far west edge of Lot "C", and 1 foot before (south of) the 4th un-numbered Light Pole (counting from from north end of the path).









NFTA Boat Harbor

Lot "C

3

Bike Path

START

FINISH

